SEASONAL CLIMATE OUTLOOK STATEMENT (SCOS) SOUTH ASIA - OCTOBER TO DECEMBER 2022

Version: 23.4

SASCOF: Twenty-third South Asian Seasonal Climate Outlook Forum (SASCOF-23)

& Climate Services User Forum (CSUF)

EVENT: 26-29 September 2022, Online Event

ISSUED: 14 October 2022

VALIDITY: October to December (OND) 2022

FOR: Rainfall / Precipitation, Minimum (Min) and Maximum (Max) Temperature



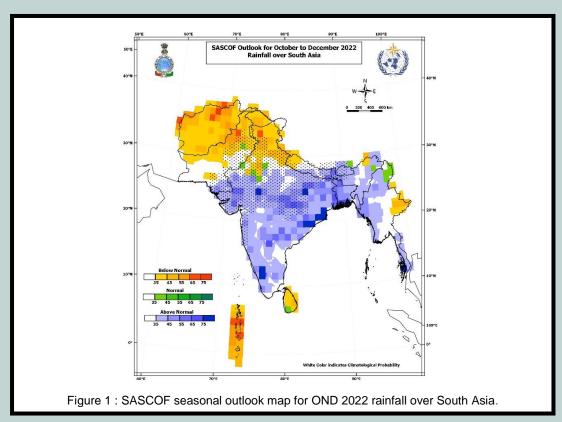
1.1: SUMMARY - REGIONAL RAINFALL



Below-normal rainfall is likely during October – December (OND) season 2022 over the extreme southern parts of the South Asia including the islands where climatologically we receive good amount of rainfall during the season. Below normal rainfall is also likely over the northwestern parts of South Asia as well as extreme eastern parts of South Asia which normally receive very low rainfall during OND season. Above normal rainfall is likely over most parts of west, central and north-east regions and remaining area of southern parts of South Asia. Remaining part of the region is likely to experience normal or climatological probability for the seasonal rainfall.

Figure 1 shows the overall seasonal precipitation outlook for October to December (OND) 2022. This is for each 1°Latitude x 1°Longitude grid box in South Asia; based on the findings of the twenty-third South Asian Seasonal Climate Outlook Forum (SASCOF-23).

This outlook map has been produced through expert assessment of the prevailing climate conditions and model outlooks from around the world. The respective tercile categories (below normal, near normal and above normal) and probabilities (%) were derived from an initial set of objective gridded model outlooks, then synthesised through collaborative assessment and scientific justification.





The colours on Figure 1 indicate the most likely of the three rainfall tercile categories for the forthcoming season, and the probability of these categories occurring.

ABOVE NORMAL NEAR NORMAL BELOW NORMAL

DOTTED AREA

- Rainfall above the upper tercile.
- Rainfall between the lower and upper tercile.
- Rainfall below the lower tercile.
- Climatologically receives very low rainfall during OND season

For more information on terciles, see the 3d: Frequently Asked Questions.

SEASONAL CLIMATE OUTLOOK STATEMENT (SCOS) SOUTH ASIA - OCTOBER TO DECEMBER 2022

Version: 23.4

SASCOF: Twenty-third South Asian Seasonal Climate Outlook Forum (SASCOF-23)

& Climate Services User Forum (CSUF)

EVENT: 26-29 September 2022, Online Event

ISSUED: 14 October 2022

VALIDITY: October to December (OND) 2022

FOR: Rainfall / Precipitation, Minimum (Min) and Maximum (Max) Temperature



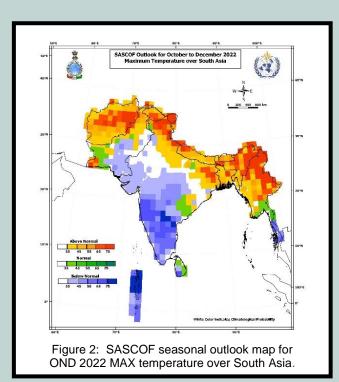
1.2: SUMMARY – REGIONAL MAX & MIN TEMPERATURE

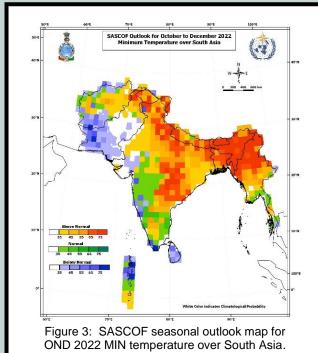


During the season, normal to above normal maximum temperatures are likely over northwest, northeast parts of South Asia including foothills of Himalaya. The maximum temperature is likely to be below normal over the west, central and southern parts of South Asia. The minimum temperature is likely to be above normal over most part of the region except parts of west, northwest and southern parts of South Asia.

Figure 2 and Figure 3 show the overall seasonal maximum (left) and minimum (right) temperature outlook for October to December (OND) 2022. This is for each 1°Latitude x 1°Longitude grid box in South Asia; based on the findings of the twenty-third South Asian Seasonal Climate Outlook Forum (SASCOF-23).

The temperature outlook maps have been produced through expert assessment of the prevailing climate conditions and model outlooks from around the world. The respective tercile categories (below normal, near normal and above normal) and probabilities (%) were derived from an initial set of objective gridded model outlooks, then synthesised through collaborative assessment and scientific justification.







The colours on Figure 2 and Figure 3 indicate the most likely of the three maximum and minimum temperature tercile categories for the forthcoming season, and the probability of these categories occurring.

ABOVE NORMAL NEAR NORMAL BELOW NORMAL

- Max/Min temperature above the upper tercile.
- Max/Min temperature between the lower and upper tercile.
- Max/Min temperature below the lower tercile.

For more information on terciles, see the 3d: Frequently Asked Questions.

1.3: OUTLOOK CONSIDERATIONS SUMMARY

Factors that have been assessed to produce this outlook include:

This SCOS aims to ...

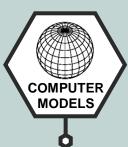
- Communicate the regional outlook for the upcoming seasons rainfall pattern in South Asia.
- Offer guidance to facilitate NMHSs preparations of national level seasonal outputs.

This is because weather, seasonal & climate predictions can be used to ...

- Inform decision making & risk management.
- Enable adaptation to future conditions
- · Mitigate impacts.











Emerging large-scale climate drivers have been reviewed, e.g.

- The El Niño Southern Oscillation (ENSO)
- The Indian Ocean Dipole (IOD).

Model simulations from around the world have been assessed to ...

- Establish the prevailing conditions.
- · Produce this outlook.

The target audience is...

- The regions NMHSs.
- The NMHSs are available to guide climate service users.

Organisations Supporting & Contributing to the SASCOF Forum:



National Meteorological & Hydrological Services (NMHSs) and representatives from various sector users, work alongside the co-sponsors of this SASCOF forum including the ...

- India Meteorological Department (IMD), which is a WMO designated 1.5e: Regional Climate Centre, Pune, for Region II: Asia.
- Indian Institute of Tropical Meteorology (IITM).
- World Meteorological Organization (WMO).
- UK Met Office (UKMO)
- Regional Integrated Multi-hazard Early-warning System (RIMES).

Additional international and regional organisations contributing to this forum include the:

- Japan Meteorological Agency (JMA).
- Korea Meteorological Administration (KMA).
- International Research Institute for Climate and Society (IRI).
- United Nations Economic and Social Commission for Asia and the Pacific (UNESCAP)
- International Water Management Institute (IWMI)
- WMO Global Producing Centres of Long Range Forecasts (GPCs-LRF) and the WMO Lead Centre for Long Range Forecast Multi-Model Ensemble (LC-LRFMME).

1.4: SUMMARY - NATIONAL

A summary of the October to December (OND) 2022 overall rainfall, maximum and minimum temperature outlook, for the SASCOF member countries in South Asia has been provided in the table below.

	MAXIMUM MINIMUM				
COUNTRY	RAINFALL	TEMPERATURES	TEMPERATURES		
AFGHANISTAN	Below normal rainfall is likely over most parts of the country.	Above normal maximum temperatures are likely for this season.	Normal to above normal minimum temperatures are likely over most parts of the country except north and southwest regions.		
BANGLADESH	Above normal rainfall is likely over Bangladesh.	Warmer than normal maximum temperature is likely during the season.	Warmer than normal minimum temperature is likely during the season.		
BHUTAN	The country as a whole is expected to experience above normal rainfall.	The country as a whole is expected to experience slightly above normal maximum temperature.	The country as a whole is expected to experience slightly above normal minimum temperature.		
INDIA	Above normal rainfall over most parts of the country except northern regions.	Normal to below normal over most parts of India, except north, northeast regions and foothills of Himalaya where above normal maximum temperatures are likely	Above normal minimum temperatures are likely over most parts of the country except western parts of peninsular India where normal to below normal minimum temperatures are likely		
MALDIVES	Below normal rainfall is likely across Maldives	Maximum Temperature to be below normal	Minimum temperatures are likely to be below normal over northernmost atolls & normal over rest of the country.		
MYANMAR	Rainfall is likely above normal in the Southern part of Myanmar, below normal in the Eastern part of Myanmar and about normal in the remaining areas.	Maximum temperature is likely above normal in the Upper Myanmar Areas and about normal in the remaining areas.	Minimum temperature is also likely above normal in the Upper Myanmar Areas and about normal in the remaining areas.		
NEPAL	Normal to above normal Precipitation is likely during the OND 2022 over Nepal.	Normal to above normal maximum temperature is likely during the OND 2022 over Nepal.	Above normal minimum temperature is likely during the OND 2022 over Nepal.		
PAKISTAN	Below-normal rainfall is expected in north, nearly normal across areas in centre, south & southwest of the country.	Maximum temperature is to remain above normal across whole of the country	Minimum temperature is to remain above normal across whole of the country		
SRI LANKA	Below normal rainfalls are likely over most parts of the island during except Northern and Northwestern parts where there is no clear signal.	Maximum temperatures are likely to be below normal during OND 2022.	Above normal minimum temperatures are likely during OND 2022.		
DETAILS	SASCOF: SASCOF -23	Issued: 14 OCT 2022	Validity: OND 2022		

1.5A: DISCLAIMER

- It remains essential that you consult your country's National Meteorological & Hydrological Service (NMHS) for the official & latest outlook for your country.
- No person should act based on the contents of this report without first obtaining additional professional advice, which is specific to one's requirements.
- Any geographical boundaries shown in this report do not necessarily correspond to political boundaries.

1.5B: NATIONAL SEASONAL OUTLOOK INFORMATION

For more information and further updates on the outlook for the national scale, the respective National Meteorological and Hydrological Services (NMHSs) may be consulted. Further information can be found at:

COUNTRY	ORGANISATION	LANGUAGES	LINK(S)
Afghanistan	AMD	-	www.amd.gov.af
Bangladesh	BMD	English & Bengali	www.bmd.gov.bd
Bhutan	NCHM	English	https://www.nchm.gov.bt/home/pageMenu/776
India	IMD	English & Hindi	https://imdpune.gov.in/ http://rcc.imdpune.gov.in/Products.html
Maldives	MMS	English & Dhivehi	https://www.meteorology.gov.mv/downloads#re ports
Myanmar	DMH	English & Myanmar	https://www.moezala.gov.mm/moonson- weather-forecast
Nepal	DHM	Nepali	http://www.dhm.gov.np/climate/
Pakistan	PMD	English & Urdu	www.pmd.gov.pk
Sri Lanka	DOM	Sinhala, Tamil & English www.meteo.gov.lk	

1.5C: NATIONAL POINTS OF CONTACT

COUNTRY	ORGANISATION	POINT OF CONTACT	EMAIL
Afghanistan	AMD	-	-
Bangladesh	BMD	Dr. Md. Abdul Mannan S M Quamrul Hassan	mannan_u2003@yahoo.co.in smquamrul77@yahoo.com
Bhutan	NCHM	Ms. Phuntsho Wangmo Monju Subba	pwangmo@nchm.gov.bt msubba@nchm.gov.bt
India	IMD	Dr. O.P. Sreejith	sreejith.op@gmail.com
Maldives	MMS	-	mwo@met.gov.mv
Myanmar	DMH	Ms. Chaw Su Hlaing Dr. May Khin Chaw	chawsuhlaing.dmh@gmail.com mkhinc@gmail.com
Nepal	DHM	Dr. Inidra Kadel	kadelindira@gmail.com
Pakistan	PMD	Dr. S. Sarfaraz Dr. Zaheer Ahmad Babar	sarfarazmet@hotmail.com zaheer_a_babar@hotmail.com
Sri Lanka	DOM	-	metdpa@meteo.gov.lk met.seasonalprediction@gmail.com

1.5D: SASCOF UPDATE SCHEDULE (AT TIME OF WRITING)

The original SASCOF product is available at http://rcc.imdpune.gov.in/sascof.php under 'Consensus Statement'
This enhanced SCOS will be available at the same link, under 'Enhanced SASCOF Outlook'.

SASCOF	AREA / ORGANISATION	SEASON	RELEASE DATE
SASCOF-23	REGIONAL	OND 2022	Sep 2022
SASCOF-24	REGIONAL	DJF 2022/23	Nov 2022
SASCOF-25	REGIONAL	JJAS 2023	Apr 2023
SASCOF-25 Update	REGIONAL	JJAS 2023 (Update)	May 2023
SASCOF-26	REGIONAL	OND 2023	Sep 2023

1.5E: REGIONAL CLIMATE CENTRE, PUNE

World Meteorological Organisation (WMO) Regional Climate Centres (RCCs) perform mandatory functions, covering the domains of long-range forecasting (LRF), climate monitoring, data services, and training.

RCC (RA Region II) India Meteorological Department, Pune, fulfills this role in South Asia. Its website (http://rcc.imdpune.gov.in/) provides access to operational long-range forecasting products, operational climate monitoring products, the SASCOF Products, and SASCOF event information.

SEASONAL CLIMATE OUTLOOK STATEMENT (SCOS) SOUTH ASIA – OCTOBER TO DECEMBER 2022

CONTENTS

1.1: SUMMARY - REGIONAL RAINFALL	1
1.2: SUMMARY - REGIONAL MAX & MIN TEMPERATURE	2
1.3: OUTLOOK CONSIDERATIONS SUMMARY	3
1.4: SUMMARY - NATIONAL	4
1.5a: Disclaimer	4
1.5b: National Seasonal Outlook Information	5
1.5c: National Points of Contact	5
1.5d: SASCOF Update Schedule (at time of writing)	5
1.5e: Regional Climate Centre, Pune	5
PART 2 – SASCOF OUTLOOK FOR OND 2022	6
2a: SASCOF-23 Event Overview	6
2b: Current Conditions	7
2c: Status of the Climate Drivers	7
2d: Comparison – Last Years Observed Versus This Season's Outlook	7
2e: The Climate Models Considered	8
2f: Confidence, Skill & Uncertainty	
2g: Verification of Last Years Outlooks	10
PART 3 – SUPPORTING DOCUMENT	11
3a: Climate Drivers - Background	11
3b: The SASCOF Process	12
3c: SASCOF & CSUF Background	
3d: Frequently Asked Questions	
3e: Find Out More / Useful Links:	16
3f: Acronyms	17

PART 2 – SASCOF OUTLOOK FOR OND 2022

2A: SASCOF-23 EVENT OVERVIEW

This regional seasonal rainfall, maximum (max) and minimum (min) temperature outlook for October to December (OND) 2022 over South Asia, has been collaboratively developed during:

Event:	The twenty-third session of the South Asian Climate Outlook Forum (SASCOF-23) & associated Climate Service User Forum (CSUF).
Location:	Online event
Date:	26-29 September 2022
Host:	RCC IMD Pune (Online)
Participants:	National Meteorological & Hydrological Services (NMHS) experts, from 9 countries including Afghanistan, Bangladesh, Bhutan, India, Maldives, Myanmar, Nepal, Pakistan & Sri Lanka. Sector Users: Representing government, water, agriculture, disaster risk reduction & health. Additional experts & facilitators: WMO, RCC Pune, IITM, UKMO, RIMES, JMA, KMA & IRI
Co-ordinated by:	The India Meteorological Department (IMD), which is also the WMO Regional Climate Centre (RCC) for South Asia, the Regional Integrated Multi-hazard Early-warning System (RIMES) & the UK Met Office (UKMO).
Pre/Post COF:	
Find out More:	Go to '3b: The SASCOF Process' & '3c: SASCOF & CSUF Background' sections.

SEASONAL CLIMATE OUTLOOK STATEMENT (SCOS) SOUTH ASIA – OCTOBER TO DECEMBER 2022

Version: 23.4

2B: CURRENT CONDITIONS

Observed rainfall for the month of September 2022 was above normal over most parts of the central, northeast, and eastern parts of the region. It was normal to below normal over the northwest and southern parts of the region.

Observed mean temperatures for the month of September 2022 for South Asia were near the average over most parts of the region, except for some parts of the north, northeast, and north-western region, which experienced above average mean temperatures.

2C: STATUS OF THE CLIMATE DRIVERS



El Niño-Southern Oscillation (ENSO)

Currently, La Niña conditions are prevailing over the equatorial Pacific region. The latest global model outlooks indicate that the La Niña conditions are likely to continue up to the end of the year.

Indian Ocean Dipole (IOD)

Currently, negative Indian Ocean Dipole (IOD) conditions are prevailing over the Indian Ocean. The recent outlooks from coupled global models suggest that the negative IOD conditions are likely to weaken by the end of the year.

To find out more about the region's climate drivers, please see '3a: Climate Drivers - Background'.

2D: COMPARISON - LAST YEARS OBSERVED VERSUS THIS SEASON'S OUTLOOK

	2021 Post Monsoon Season (OND)	2022 Post Monsoon Season (OND)
Climate drivers	 The La Niña conditions were prevailing from October 2021 to May 2022. From October 2021 to April 2022, neutral IOD conditions were observed over the Indian Ocean and the DMI was negative side of its normal. 	 At present, La Niña conditions are prevailing over the equatorial Pacific region with the Niño 3.4 index is about -0.8. The latest global model outlooks indicate that the La Niña conditions are likely to continue up to the end of the year. At present, negative Indian Ocean Dipole (IOD) conditions are prevailing over the Indian Ocean. The recent outlooks from coupled global models suggest that the negative IOD conditions are likely to weaken by the end of the year.
Rainfall	 Below normal rainfall was received over most of the areas of north, north-west regions, and parts of northeast regions of South Asia. Above normal rainfall was received over most areas of central, south, and along the foothills Himalayas. The remaining areas of the region received normal rainfall. 	 Below-normal rainfall is likely during October – December (OND) season 2022 over the extreme southern parts of South Asia including the islands which climatologically receive good amount of rainfall during the season. Below normal rainfall is also likely over the northwestern parts of South Asia as well as extreme eastern parts of South Asia which normally receive very low rainfall during the OND season. Above normal rainfall is likely over most parts of the west, central and north-east regions and the remaining area of southern parts of South Asia. The remaining part of the region is likely to experience normal or climatological probability for seasonal rainfall.

SEASONAL CLIMATE OUTLOOK STATEMENT (SCOS) SOUTH ASIA – OCTOBER TO DECEMBER 2022

Version: 23.4

	2021 Post Monsoon Season (OND)	2022 Post Monsoon Season (OND)
Temperature	Observed mean temperatures for the month of September 2022 for South Asia were near the average over most parts of the region, except for some parts of the north, northeast, and north-western region, which experienced above average mean temperatures.	 During the season, normal to above normal maximum temperatures are likely over northwest, northeast parts of South Asia including the foothills of the Himalaya. The maximum temperature is likely to be below normal over the west, central and southern parts of South Asia. The minimum temperature is likely to be above normal over most part of the region except parts of west, northwest and southern parts of South Asia.

2E: THE CLIMATE MODELS CONSIDERED



Models selected for Multi Model Ensemble (MME):

vioueis selected for Matti Model Effsettible (MML).				
Model Name	Hindcast Period for Rainfall	Hindcast Period for Temperature	Calibrated / Uncalibrated	Calibrated with (SST, PPN, etc) or N/A
RSMAS-NCAR-CCSM4	1982-2010	1993-2018	CALIBRATED	SST & PPN
NCEP-CFsV2	1982-2010	1993-2018	CALIBRATED	SST & PPN
CanCM4i	1982-2010	1993-2018	CALIBRATED	SST & PPN
NASA-GEOS_S2S	1982-2010	1993-2018	CALIBRATED	SST & PPN
GEM-NEMO	1982-2010	1993-2018	CALIBRATED	SST & PPN
MMCFS	1982-2010	1993-2018	CALIBRATED	SST & PPN
ECMWF	1982-2010	1993-2018	CALIBRATED	SST & PPN
JMA	1982-2010	1993-2018	CALIBRATED	SST & PPN

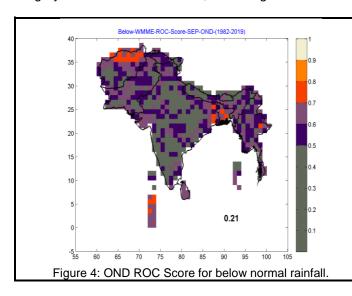
2F: CONFIDENCE, SKILL & UNCERTAINTY

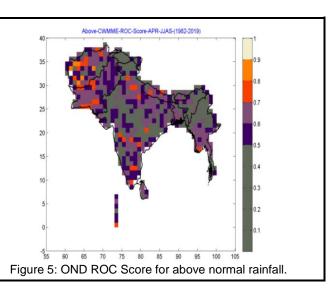
The next figures illustrate the distribution of skill when predicting the below and above average tercile categories over the South Asia region. Specifically, this is the ROC score of the multi-model average, where 100% (1.0 as shown on the scale) represents perfect skill and 50% (0.5 as shown on the scale) equals chance.

Confidence & Skill - Rainfall

Figure 4 shows that most of Pakistan, Afghanistan, some parts of north and west India, southern islands and eastern parts of the South Asian region are coloured violet to orange for below normal rainfall, indicating skill of approximately 60-80% for these regions. The central and peninsular parts of India and regions along the foothills of Himalayas are coloured grey, indicating less skill for these locations.

Figure 5 for above normal rainfall has similarities to the patterns shown in Figure 4. However, Figure 5 does have slightly less grey over some central-India, indicating better skill in these places.





Confidence & Skill - Maximum and Minimum Temperature

Figure 6 (for below normal maximum temperatures) shows that most parts of the South Asian region are coloured violet to orange, indicating skill of approximately 60-80% for these regions. However, central and eastern India, Bangladesh, west Myanmar and parts of Afghanistan are coloured grey indicating less skill for these locations.

Figure 7 (for above normal maximum temperatures) shows that parts of Pakistan, most of Afghanistan, India (except for central and the north peninsular region), Bhutan, Sri Lanka, Maldives, northern parts of Myanmar are coloured violet to orange, indicating skill of approximately 60-80% for these regions. However, the areas over eastern India, south Myanmar and parts of Nepal are coloured grey indicating less skill for these locations.

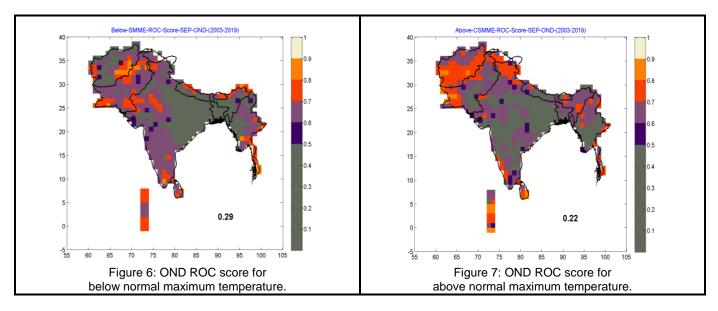
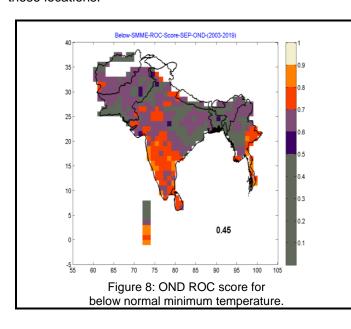
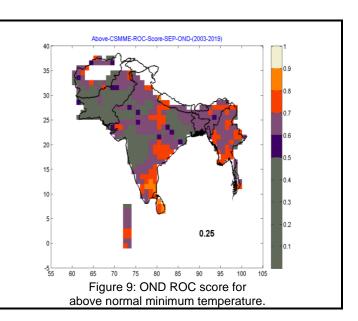


Figure 8 (for below normal minimum temperatures) shows that that most of India, Myanmar, Sri Lanka, Maldives, eastern Bhutan and some parts of northern Pakistan are coloured violet to orange, indicating skill of approximately 60-80% for these regions. However, there is grey over the eastern parts of India indicating lower skill.

Figure 9 (for above normal minimum temperatures) has similarities to the patterns shown in Figure 8. However, Figure 9 does have slightly more orange colour over central and eastern India indicating higher skills in these places. That said, some parts of west India, southern parts of Pakistan and Afghanistan are coloured grey indicating less skill for these locations.





2G: VERIFICATION OF LAST YEAR'S OUTLOOKS

Observed rainfall versus the SASCOF outlook

Figure 10 shows the SASCOF rainfall outlook map for the OND 2021 summer monsoon season. This suggested:

- Below-normal rainfall over the southern parts of South Asia including the islands as well as over the northwestern and northern parts of South Asia including some areas along the foothills of the Himalayas.
- Above normal rainfall over most parts of west, central, and north-east regions of South Asia. Normal rainfall was
 forecasted over the remaining parts of the region.

Figure 11 shows the observed rainfall distribution anomaly during the OND 2021 monsoon season over South Asia. This is expressed as the grid-point rainfall tercile categories¹. It was seen that for the parts of the region where a climatologically good amount of rainfall is received during the season, both the forecast and realized rainfall categories were the same. However, the model forecast was not correct over the southern part of the region including the islands. However, the below-normal rainfall forecast over the north and northwestern parts of the region matched well with the observed category. The SASCOF outlook for the 2021 October to December season rainfall was accurate in most areas, except the islands and parts of northeast regions of South Asia.

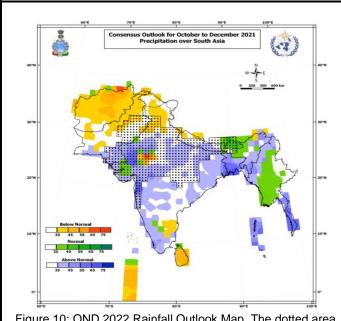
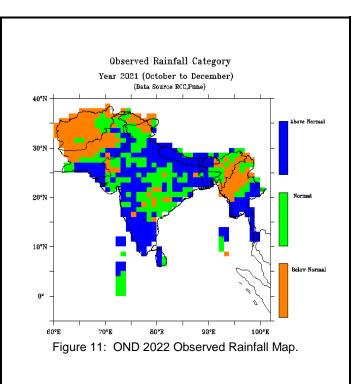


Figure 10: OND 2022 Rainfall Outlook Map. The dotted area showed in the map climatologically receives very low rainfall during OND season.



Challenges	Description
Production process	 There are a variety of different methods applied to build a seasonal outlook, including dynamical model output from global climate models, calibrated global model output, and statistical methods. The skill of the method also varies across the region. One-way SASCOF is acting to improve this is by adopting an objective forecast methodology.
Modelling	 The teleconnections between the South Asian rainfall/temperature and climate drivers like ENSO and IOD are not fully captured by climate models yet. Rainfall and temperature over the South Asian region are highly influenced by intra-seasonal variabilities like Madden Julian Oscillation (MJO), Monsoon Intra-seasonal Oscillation (MISO) etc, which are outside of the predictability limits of the seasonal outlook. The regional rainfall over the monsoon season depends on synoptic scale systems like monsoon depressions and low-pressure areas. These contribute substantially to rainfall totals and local variations, which cannot be forecasted on a seasonal scale well in advance. This can make a major difference in the forecast and observed rainfall at a local level.

¹ Based on a merged dataset created using various gridded data sets like CHIRPS, IMD, BMD, etc; with a base period of 1982-2010.

PART 3 – SUPPORTING DOCUMENT

CLIMATE

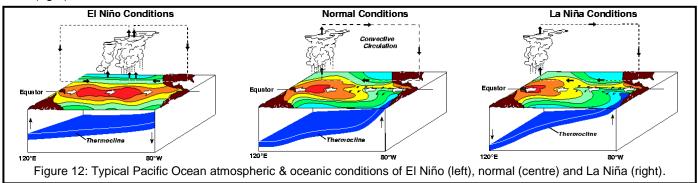
3A: CLIMATE DRIVERS - BACKGROUND

South Asia has a diverse climate which is dominated by a monsoon system. To determine the expected state of the monsoon over the South Asian region for the coming months, the SASCOF forum deliberates on the relative influence of various observed and emerging climatic features. This is because slowly evolving climate drivers provide a source of predictability on seasonal timescales.

Climate drivers such as the El Niño-Southern Oscillation (ENSO) and the associated tropical Pacific sea surface temperatures (SST) over the equatorial Pacific, the Indian Ocean Dipole (IOD), winter and spring snow cover area over Eurasia, and land surface temperature anomalies can all have an influence on the conditions during the monsoon season. While, variability also exists within the season, driven by intra-seasonal oscillations such as the Madden-Julian Oscillation; the influence of the monsoon climate drivers have been outlined below.

El Niño/Southern Oscillation (ENSO)

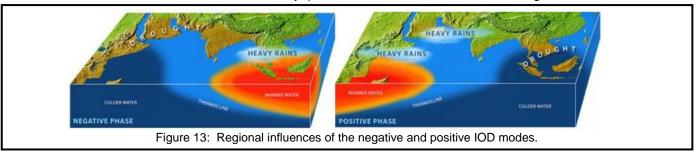
ENSO is a coupled atmosphere-ocean phenomenon that occurs in the tropical Pacific Ocean. ENSO is one of the global scale climate phenomena that have a significant influence on the year-to-year variability of the monsoon over South Asia. Figure 12² illustrates the typical atmospheric and oceanic characteristics of El Niño (left), normal (centre) and La Niña (right) conditions over the Pacific Ocean.



El Niño (La Niña) conditions are known to typically weaken (strengthen) the South Asian southwest monsoon circulation and reduce (enhance) the rainfall over much of the region. However, it is recognised that there is large uncertainty in the evolution of ENSO conditions and its impact on the regional rainfall distribution from one year to another. It has also been shown that during northeast monsoonal rainfall over Sri Lanka, rainfall is generally enhanced (suppressed) during El Niño (La Niña) years. During El Niño events a reduction in tropical cyclone activity can occur over the Bay of Bengal between May and November.

Indian Ocean Dipole (IOD)

IOD is an irregular oscillation of sea-surface temperatures in the tropical Indian Ocean, in which the western part becomes alternately warmer (positive phase) or colder (negative phase) than the eastern part. Figure 13³ shows the influence of the positive and negative IOD modes on the region. In general, negative IOD is associated with a weaker than normal monsoon over South Asia. Conversely, positive IOD is associated with a stronger than normal monsoon.



Eurasia Snow

In general, the Eurasian snow cover area during winter and spring has an inverse relationship with the subsequent South Asian summer monsoon rainfall i.e., Winters with extensive (little) snow cover over Eurasia, tend to be followed by summers with less (more) monsoonal rainfall.

² Source: NOAA Pacific Marine Environmental Laboratory (https://www.pmel.noaa.gov/elnino/schematic-diagrams)

³ Source: illustration by E. Paul Oberlander, ©Woods Hole Oceanographic Institution.

SEASONAL CLIMATE OUTLOOK STATEMENT (SCOS) SOUTH ASIA – OCTOBER TO DECEMBER 2022

Version: 23.4

3B: THE SASCOF PROCESS

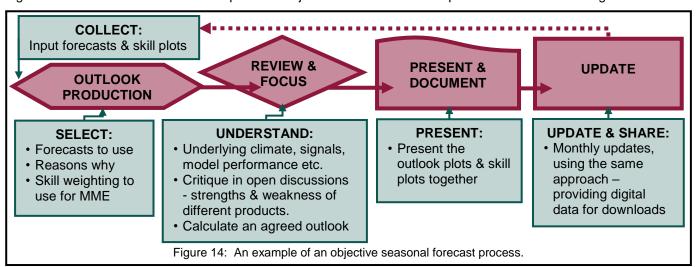
Preparing the SASCOF Outlook

This seasonal outlook statement for South Asia was prepared based on:

- The expert assessment of prevailing large-scale global climate drivers.
- Operational and experimental long-range forecasts based on dynamical and statistical models generated by various operational and research centres of the world.
- Experimental models developed during capacity-building workshops conducted for the South Asian countries in association with previous and current SASCOF sessions.

The WMO pilot for objective seasonal forecast methods

Following recommendations from the Regional Climate Outlook Forum (RCOF) review in 2017, the WMO has developed guidance on 'Operational Practices for Objective Seasonal Forecasting'. This proposes the adoption of an objective (and replicable) methodology when producing seasonal climate outlooks, to underpin products and services at the regional and national levels. An example of an objective seasonal forecast process is illustrated in Figure 14.



Alongside four other RCOFs, SASCOF has been selected as a pilot to demonstrate best practices based on the WMO guidance and its ten principles for Operational Seasonal Forecasting. An objective approach (recognising that some subjectivity will still exist) for seasonal outlooks has been developed and a programme of work is ongoing, including...

- 1. Identification of skillful seasonal forecast methodologies for the South Asia region.
- 2. Identifying the necessary resources for developing and operationalising such methodologies, and
- 3. Assembling and coordinating the cooperation among the institutions that could be involved in further developing and operationalising skillful seasonal outlook systems.

SASCOF Relation to NCOF / NMF

The National Climate Outlook Forum/National Monsoon Forum (NCOF/NMF) platforms aim to strengthen the flow of climate information from the regional scale to the national-level, alongside two-way feedback between NMHSs and sector users (see Figure 15). These forums have been able to establish the global-regional-national connection of standard seasonal climate information. So, the emphasis now is on the creation of a strong national level "pull" to strengthen flows of all relevant inputs to generate nationally appropriate products and services.

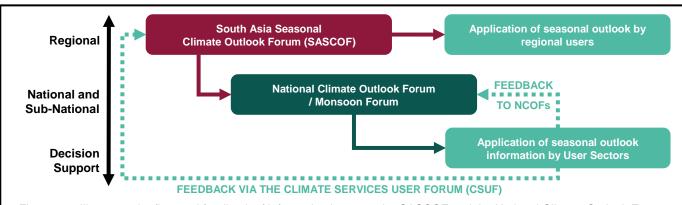


Figure 15: Illustrates the flow and feedback of information between the SASCOF and the National Climate Outlook Forum (NCOF), also known as National Monsoon Forum (NMF). These events then facilitate the application of the information by the user community at national and sub-national levels.

SEASONAL CLIMATE OUTLOOK STATEMENT (SCOS) SOUTH ASIA – OCTOBER TO DECEMBER 2022

Version: 23.4

3C: SASCOF & CSUF BACKGROUND

History of SASCOF

Asia has large differences in climatology on sub-regional scales. Thus, the WMOs Forum on Regional Climate Monitoring, Assessment and Prediction for Regional Association II' (FOCRA II) recommended sub-regional RCOFs, devoted to the specific needs of countries with common climatological characteristics.

The South Asian Climate Outlook Forum (SASCOF) was therefore implemented in 2010, to focus on the climate information needs of nations affected by the Asian monsoon climate. Since then, the SASCOF has developed to include a Climate Service User Forum (CSUF), and this combined event is now held twice a year (typically in April and September).

The history of the SASCOF is summarised below. More detail regarding the SASCOF events and products can be found at http://rcc.imdpune.gov.in/Sascof.html.

SASCOF EVENT	DATE	LOCATION	SEASON	CSUF SECTOR	ASSOCIATED TRAINING / PRE-COFs
SASCOF-23	26-29 SEP 2022	Online event	OND	Water, Agriculture, DRR & Health.	-
SASCOF-22	26-28 APR 2022	Online event	JJAS	Water, Agriculture, DRR & Health.	Introduction to the IRI CPT
SASCOF-21	25 NOV 2021	Online event	DJF	-	-
SASCOF-20	27-28 & 30 SEP 2021	Online event	OND	Water, Agriculture, DRR & Health.	
SASCOF-19 Update	10 JUN 2021	Online event	JJAS	-	-
SASCOF-19	26-28 APR 2021	Online event	JJAS	Water, Agriculture, Disaster Risk Reduction (DRR) & Health	Pre-COF training conducted online during 19-20 April 2021. Online training conducted on Seasonal Prediction to Operational services in South Asia, 22 Feb-11 Mar 2021
SASCOF-18	23 NOV 2020	Online event	DJF	-	-
SASCOF-17	23/24/28 SEP 2020	Online Event	OND	Water & Agriculture	-
SASCOF-16 update	08 JUN 2020	Online event	JAS	-	-
SASCOF-16	20-22 APR 2020	Online Event	JJAS	Water & Agriculture	Cancelled due to COVID-19.
SASCOF-15	23-25 SEP 2019	Thiruvananthapura, India	OND	Water & Agriculture	Distillation workshop - Enhancing communication & tailoring seasonal outlooks. 26-27 Sep 2019 at Thiruvananthapuram, India.
SASCOF-14	18-23 APR 2019	Kathmandu, Nepal	JJAS	Water & Agriculture	Seasonal Prediction Foundation-Level Operational Seasonal Prediction training workshop, 25-28 Feb 2019 at AIT, Bangkok.
SASCOF-13	26-28 SEP 2018	Colombo, Sri Lanka	OND	Water	
SASCOF-12	19-20 APR 2018	Pune, India		Agriculture, Health, Energy & Water	Climate Data Base Management & seasonal prediction, 13-18 Apr 2018.
SASCOF-11	25-27 SEP 2017	Male, Maldives	OND	Agriculture, Fishery & Defence	
SASCOF-10	24-26 APR 2017	Thimphu, Bhutan	JJAS	Water & Agriculture	9 th International Training Workshop on Climate Variability and Prediction (9ITWCVP) at Pune, India 13-21 Apr 2017.
SASCOF-9	27-29 SEP 2016	Nay Pyi Taw, Myanmar	OND	Agriculture	
SASCOF-8	25-26APR 2016	Colombo, Sri Lanka		Water & Health	Capacity Building Training Workshop on Seasonal Prediction, 19-23 Apr 2016.
SASCOF-7	14-15 OCT 2015	Chennai, India	OND	Agriculture	
SASCOF-6	21-22 APR 2015	Dhaka, Bangladesh	JJAS	Water	Seasonal prediction 19-20 April
SASCOF-5	22-23 APR 2014	Pune, India	JJAS	Water	Seasonal prediction 14-21 April
SASCOF-4	18-19 APR 2013 19-20 APR 2012	Kathmandu, Nepal	JJAS JJAS		Seasonal prediction 15-17 April Seasonal prediction 16-18 April
SASCOF-3 SASCOF-2	13-15 APR 2012	Pune, India Pune, India	JJAS		Seasonal prediction 16-18 April Seasonal prediction 8-12 April
SASCOF-2 SASCOF-1	13-15 APR 2010	Pune, India	JJAS	+	Ocasonal prediction 0-12 April

Aims of SASCOF

The South Asian Seasonal Climate Outlook Forum (SASCOF) is a World Meteorological Organisation (WMO) Regional Climate Outlook Forum (RCOF). It is tasked with producing a "user-relevant climate outlook products in real-time, in order to reduce climate-related risks and support sustainable development for the coming season, in sectors of critical socioeconomic significance for the region⁴".

SASCOF also provides a platform for:

- The collaborative assessment of the available prediction information and the co-development of the outlook.
- The regional networking of the climate service providers (NMHSs).
- Two-way feedback and engagement between the NMHSs and user sector representatives.
- An opportunity to promote the use of the SASCOF products and services. This is achieved through the joint SASCOF Climate Services User Forum (CSUF), which has representatives from the climate sensitive user sectors in attendance.

3D: FREQUENTLY ASKED QUESTIONS



What are the aims of this SCOS?

This Seasonal Climate Outlook Statement (SCOS) aims to:

- Produce a joint assessment of the region's upcoming monsoon season over South Asia.
- Offer guidance to the region NMHSs, to facilitate preparations of national level seasonal outlooks.
- To communicate and disseminate a regional overview, to complement the NMHSs national level seasonal outlook. Together, these can facilitate individuals, businesses, governments, and other users in their planning, decision-making, and communications, with various sector applications like water management, agriculture & food security, health, media, hydropower, etc.



How does this outlook relate to decision making?

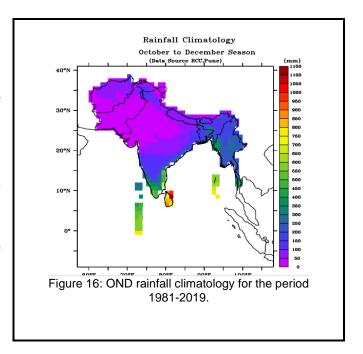
The impact of a changing climate depends on three key factors - the hazard itself, exposure levels, and vulnerability. This outlook aims to provide information on the future hazard, which can be used in conjunction with local knowledge of the exposure and vulnerability to better understand the risk.

What is normal?

In the scientific sense, normal is defined as the average climatology. For convenience the historical record or climatology period is usually about 30 years in length.

What is the rainfall climatology in South Asia?

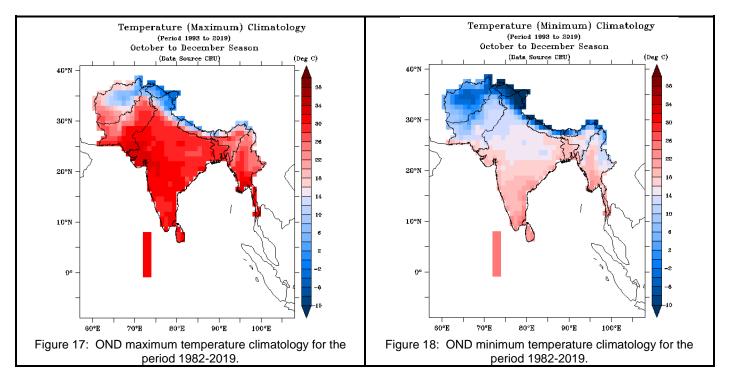
The regions 'normal' rainfall is characterised by remarkable spatial variability. Figure 16 shows the long-term historical rainfall patterns over South Asia for October to December. This information is sourced from the merged rainfall data over South Asia of RCC Pune, thus illustrating an example of the background climatology for rainfall anomalies in South Asia.



⁴https://public.wmo.int/en/our-mandate/climate/regional-climate-outlook-products

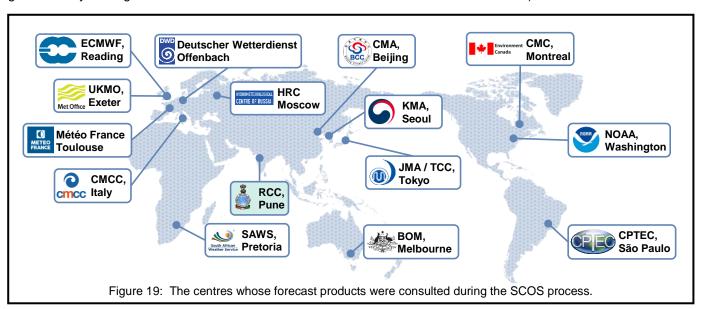
What is the temperature climatology in South Asia?

The regions 'normal' temperature is characterised by spatial variability. Figure 17 and Figure 18 show the long-term historical patterns of maximum and minimum temperature respectively, during the October to December season over South Asia. This information is sourced from the Climatic Research Unit (CRU) dataset and illustrates an example of the background climatology for temperature anomalies in South Asia.



Where does the seasonal outlook come from?

The WMO has designated 14 Global Producing Centres (GPCs) for seasonal prediction, who are part of the Global Framework for Climate Services (GFCS). The operational long-range dynamical climate models and products from the centres in Figure 19, are reviewed during the preparations of a seasonal outlook. This is in addition to statistical models generated by the regions NMHSs. The GPCs are coloured in white & RCC Pune in blue).



What is an objective forecast?

An objective forecast is an outlook created from a set of precursor data in a pre-defined way. It can therefore be reproduced exactly by others following the same pre-defined method. In contrast, subjective methods are a human estimates, based on the personal assessment and experience from one or more contributing forecasters.

SEASONAL CLIMATE OUTLOOK STATEMENT (SCOS) SOUTH ASIA – OCTOBER TO DECEMBER 2022

Version: 23.4

What are (statistical/dynamical) seasonal forecast models?

A seasonal forecast model is either a statistical model or a dynamical model of the atmosphere and ocean, designed to predict the weather and climate for a forthcoming season. Statistical models use historical relationships between the previously observed climate (e.g. El Niño indices) and the season being predicted. Whereas dynamical models attempt to replicate the physics of the ocean and atmosphere to predict what future seasons will be like.

What are terciles?

A tercile is a way of categorising data by dividing it into three equally likely categories. To evaluate terciles, data are ordered from highest to lowest and subdivided into equal sized thirds.

In this case, historical precipitation (temperature) totals for a 30-year period are ordered from wettest to driest (hottest to coldest). The 10 wettest (hottest) years are divided from the remaining 20 years by a threshold called the "upper tercile", forming the "above normal" tercile category. Similarly, the 10 driest (coldest) years are divided from the remaining 20 years by the "lower tercile" to form the "below normal" tercile category. The remaining third of years have precipitation (temperature) totals between the 2 terciles and these form the "near normal" tercile category. Figure 1, Figure and Figure shows the outlook for the forthcoming season. Here, the outlook data is compared to the historical data (the baseline) and categorised according to which tercile category it falls within.

What are ROC Scores?

Relative operating characteristic (ROC) are used for the verification of probability forecasts. In this instance it is a measure of the skill in predicting the below and above average tercile category. With ROC scores

- Perfect skill = 1.0 or 100%
- Chance = 0.5 or 50%

What is CPT calibration?

Calibration is the correction of seasonal forecasts to account for forecast errors as measured by comparing a set of trial forecasts, also known as hindcasts, with corresponding observations.

Calibration is sometimes referred to as MOS (Model Output Statistics), where the Climate Prediction Tool (CPT) is used as a tool for calibration. For more information see https://iri.columbia.edu/our-expertise/climate/tools/cpt/

What is verification and cross validation?

Verification is when a forecast or outlook is compared against a corresponding set of observations. The performance can be measured using several skill measures.

Cross validation is an efficient way of measuring the performance and skill of a forecast system. Skill measures created this way are used to reflect independent skill. This is done by removing each year one by one from a forecast system, then predicting each year using the forecast model created from the remaining years of data.

3E: FIND OUT MORE / USEFUL LINKS:

- Regional Climate Centre, IMD, Pune http://rcc.imdpune.gov.in/
- Forecasts from the 13 GPCs www.wmolc.org
- Seasonal Forecasts Explained: Videos x5 https://www.youtube.com/playlist?list=PLyLeQN0tRck2unpUh-zo8RIRiGMrbxks8
- Relative Operating Characteristic (ROC) Explained –
 https://www.metoffice.gov.uk/research/climate/seasonal-to-decadal/gpc-outlooks/user-guide/interpret-roc
- Seasonal Forecasting in South Asia: A Review of the Current Status (ARRCC, Sept 2019) https://www.metoffice.gov.uk/binaries/content/assets/metofficegovuk/pdf/business/international/scipsa_review_sea_sonal_forecasting_south_asia_final.pdf
- A Practical Guide to Seasonal Forecasts -https://www.climatecentre.org/downloads/files/A%20practical%20guide%20for%20seasonal%20forecasts_SHEAR.pdf.

3F: ACRONYMS⁵

	3F: ACRONYMS	
ACRONYM	LONG TITLE	
AGROMET	Agricultural Meteorology	
AMD	Afghanistan Meteorological Department	
ARRCC	Asia - Regional Resilience to a Changing Climate	
BMD	Bangladesh Meteorological Department	
вом	Bureau of Meteorology, Australia	
CARISSA	Climate Analysis for Risk Information & Services in South Asia (Work Package 3 of ARRCC)	
CCA	Canonical Correlation Analysis	
CFS	Climate Forecast System	
CHIRPS	Climate Hazards Group InfraRed Precipitation with Station data	
CMA	China Meteorological Administration, Beijing	
CMC	Canadian Meteorological Centre	
COLA	Center for Ocean-Land Atmospheric Studies, USA.	
СРТ	Climate Prediction Tool	
CPTEC	Center for Weather Forecasting & Climate Studies, Brazil.	
CRU	Climatic Research Unit	
CSUF	Climate Services User Forum	
DFID	Department for International Development, UK	
DHM	Department Hydrology & Meteorology, Nepal	
DJF	December, January, February	
DMH	Department of Meteorology & Hydrology, Myanmar	
DMI	Dipole Mode Index	
DOM	Department of Meteorology, Sri Lanka	
ECMWF	European Centre for Medium-Range Weather Forecasting	
ENSO	El Niño Southern Oscillation	
GFCS	Global Framework for Climate Services	
GFDL	Geophysical Fluid Dynamics Laboratory, USA.	
GLOSEA	Global Seasonal Forecasting System, UK Met Office	
GPC	Global Producing Centre	
GPC-LRF	Global Producing Centres of Long-Range Forecasts (WMO)	
HRC	Hydrometeorological Research Centre, Russia	
IBF	Impact Based Forecasting (Work Package 1 of ARRCC)	
IITM	Indian Institute of Tropical Meteorology	
IMD	India Meteorological Department	
IOD	Indian Ocean Dipole	
IRI	International Research Institute for Climate & Society, USA	
ITCZ	Inter-Tropical Convergence Zone	
JJAS	June, July, August, September	
JMA	Japan Meteorological Agency	
KMA	Korea Meteorological Administration	

ACRONYM	LONG TITLE
LRF-MME	Long Range Forecasting - Multi-Model Ensemble (WMO)
MEL	Monitoring, Evaluation & Learning.
MISO	Monsoon Intra-seasonal Oscillation
MJO	Madden Julian Oscillation
MMS	Maldives Meteorological Service
MOS	Model Output Statistics
N/A	Not Applicable.
NCEP	National Centres for Environmental Prediction
NCHM	National Center for Hydrology & Meteorology, Bhutan
NCOF	National Climate Outlook Forum
NMF	National Monsoon Forum
NMHS	National Meteorological & Hydrological Service
NMME	North American Multi-Model Ensemble
NOAA	National Oceanic & Atmospheric Administration, USA
OND	October, November, December
PMD	Pakistan Meteorological Department
RCC	Regional Climate Centre e.g., IMD
RCOF	Regional Climate Outlook Forum
RIMES	Regional Integrated Multi-Hazard Early Warning System
ROC	Receiver Operating Characteristic
SASCOF	South Asian Seasonal Climate Outlook Forum
SAWS	South African Weather Service
SCIPSA	Strengthening Climate Information Partnerships – South Asia (Work Package 2 of ARRCC)
scos	Seasonal Climate Outlook Statement
SST	Sea Surface Temperature
ТВС	To Be Confirmed
TCC	Tokyo Climate Center, Japan
Tmax	Maximum Temperature
Tmin	Minimum Temperature
UKMO	Met Office, UK
UN	United Nations
WMO (LC)	World Meteorological Organization (Lead Centre)

⁵This table may contain acronyms, not specifically mentioned in this document but are considered to still be of relevance.